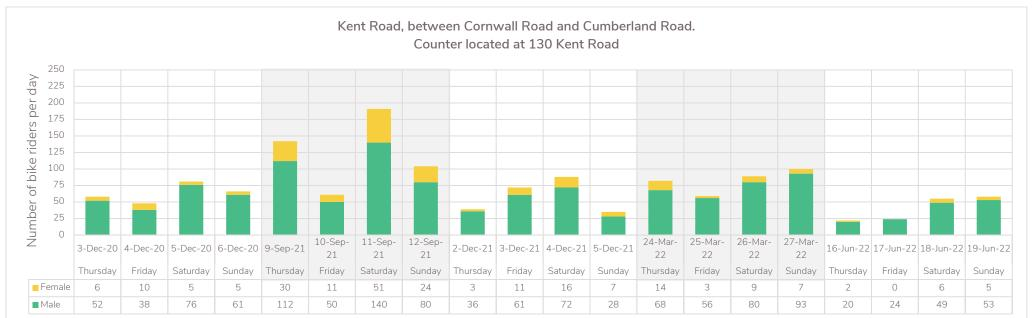
Kent Road and surrounds detailed transport survey counts

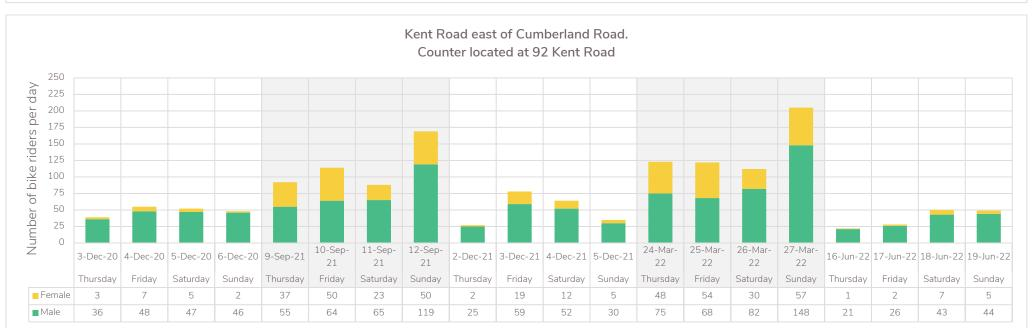
Council undertook surveys of bikes, pedestrians and vehicles across five time periods and seven survey areas around Kent Road, including:

- Thursday 3 December to Sunday 6 December 2020 before trial, out of lockdown
- Thursday 9 September to Sunday 12 September 2021 during trial, in lockdown
- Thursday 2 December to Sunday 5 December 2021 during trial, out of lockdown
- Thursday 24 March to Sunday 27 March 2022, during trial, out of lockdown
- Thursday 16 June to Sunday 19 June 2022, during trial, out of lockdown

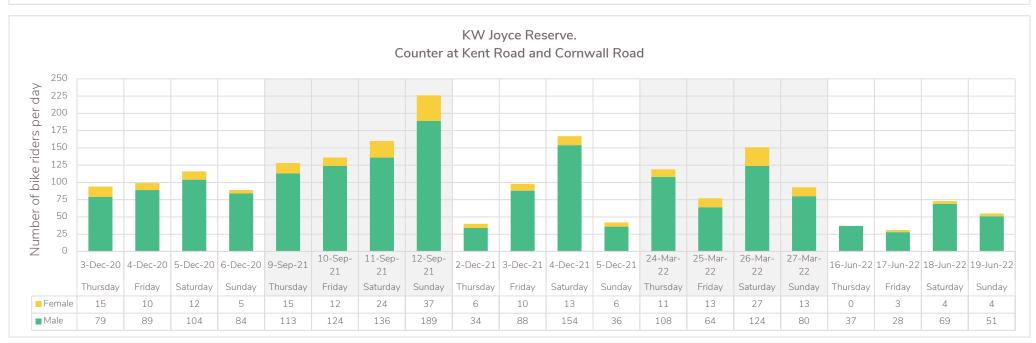
Bicycle counts

The below data shows the detailed breakdown of observed sex of bike riders as either male or female.

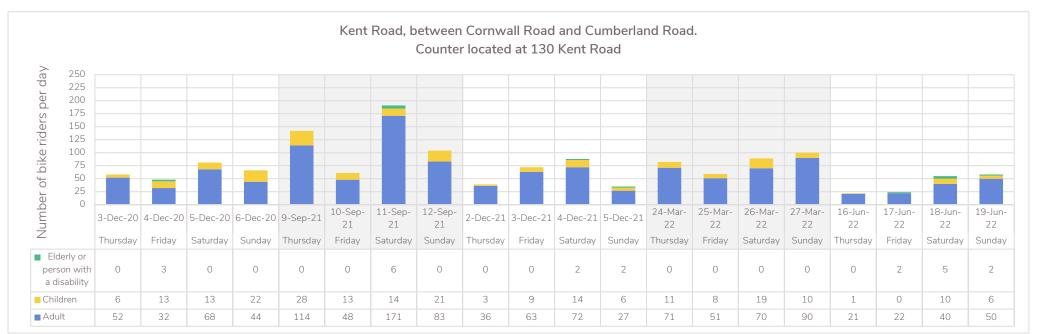


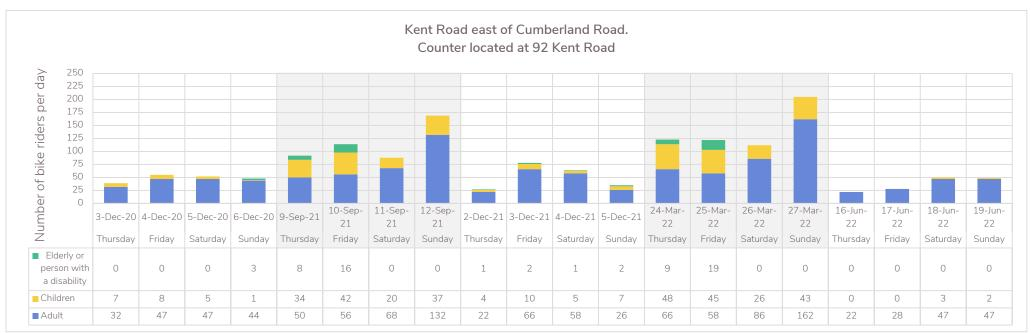


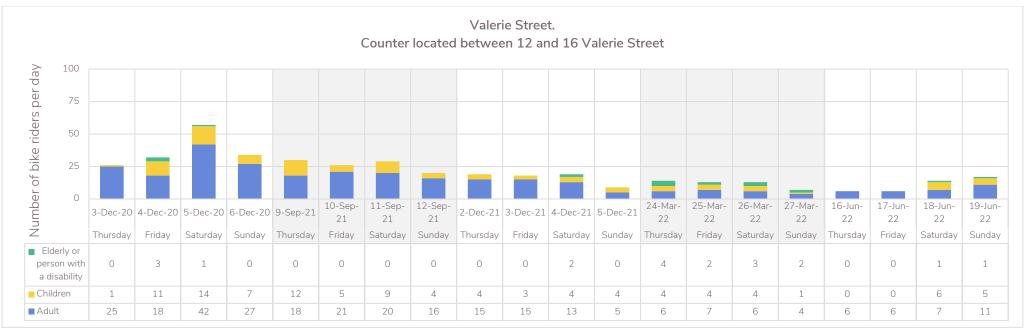


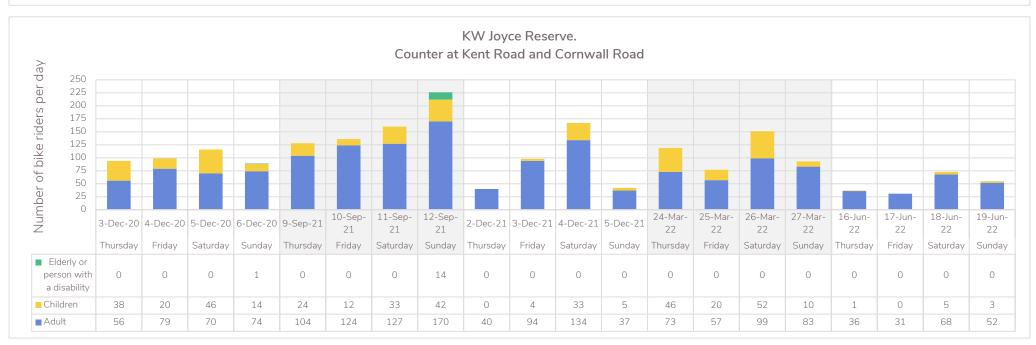


The below data shows the detailed breakdown of observed age/demographic of bike riders as either adult, children or the elderly or person with a disability.



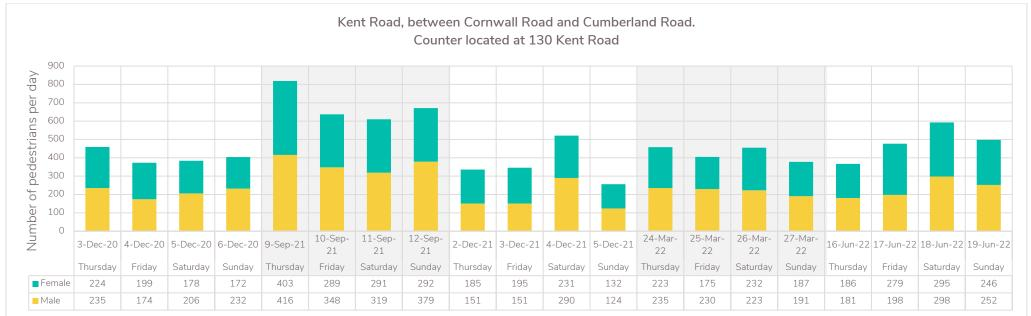


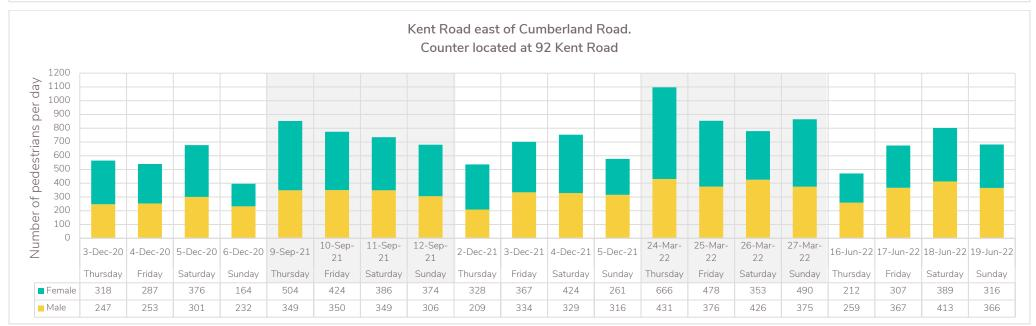




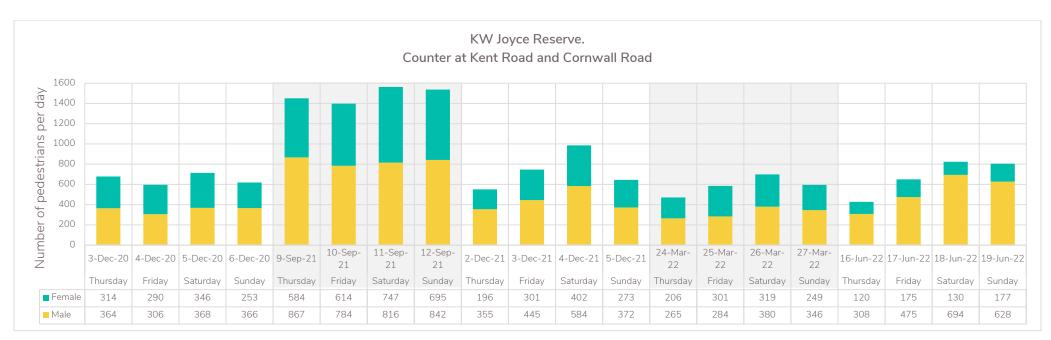
Pedestrian counts

The below data shows the detailed breakdown of observed sex of pedestrians as either male or female.



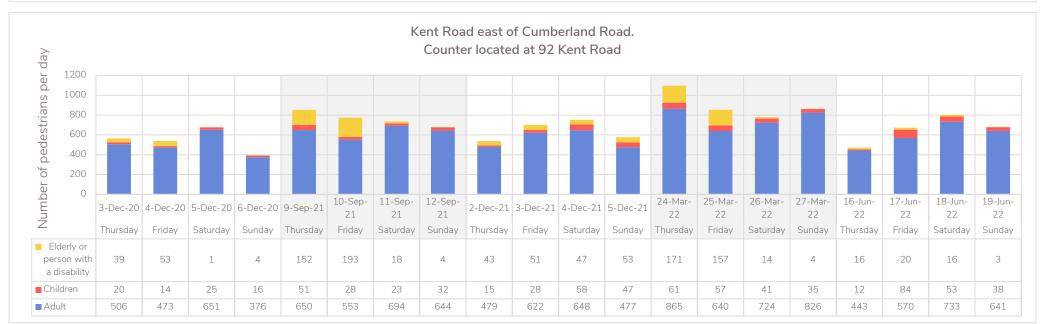




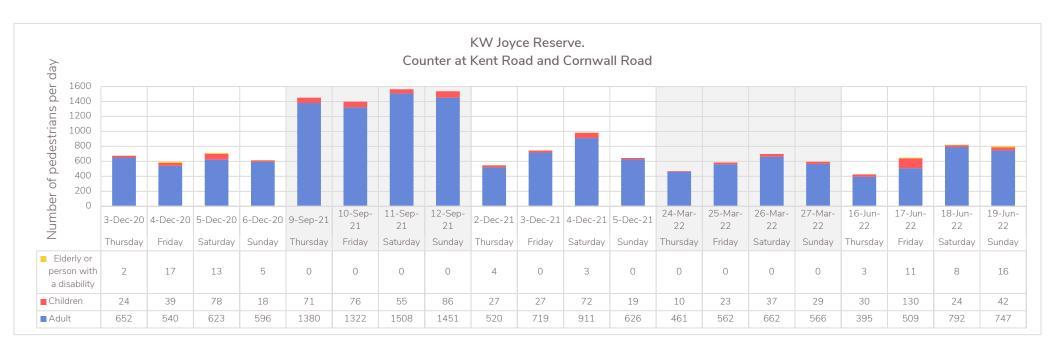


The below data shows the detailed breakdown of observed age/demographic of pedestrians, as either adult, children or the elderly or person with a disability.



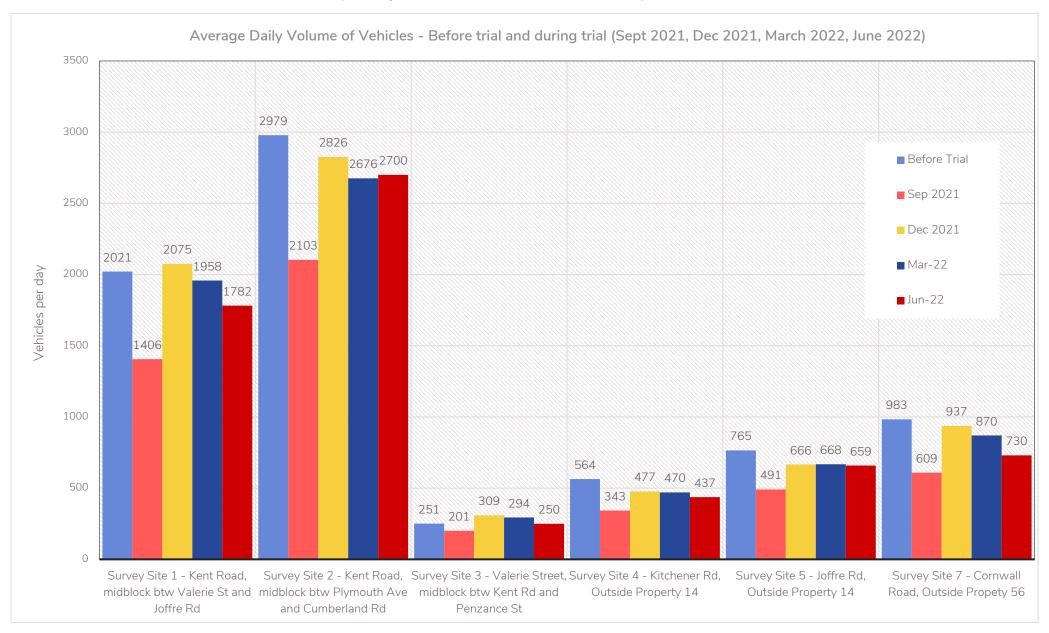




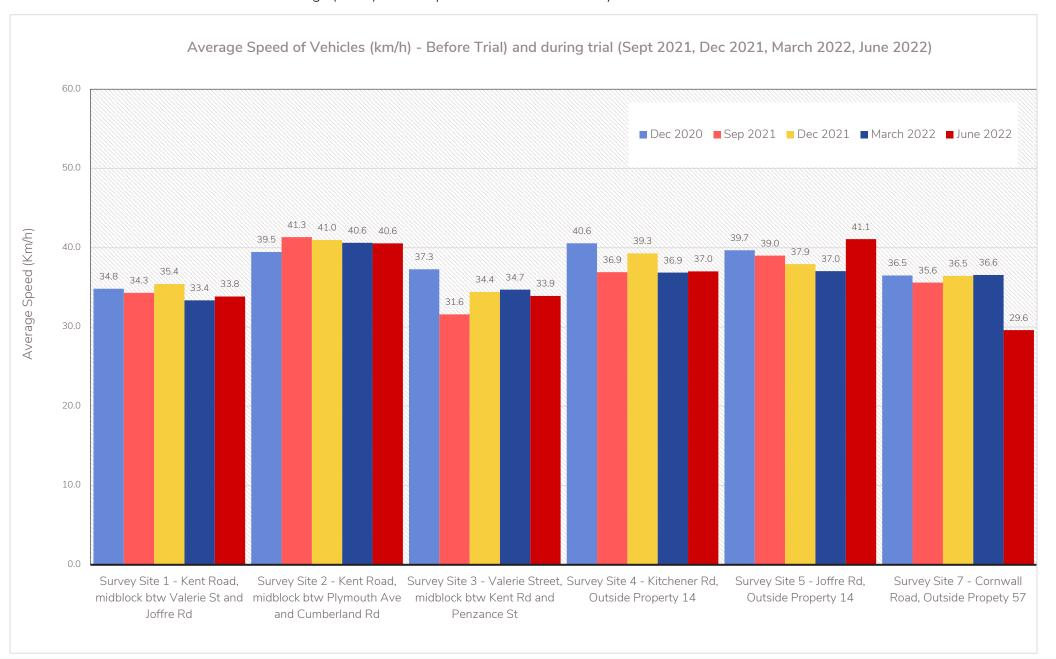


Vehicle surveys

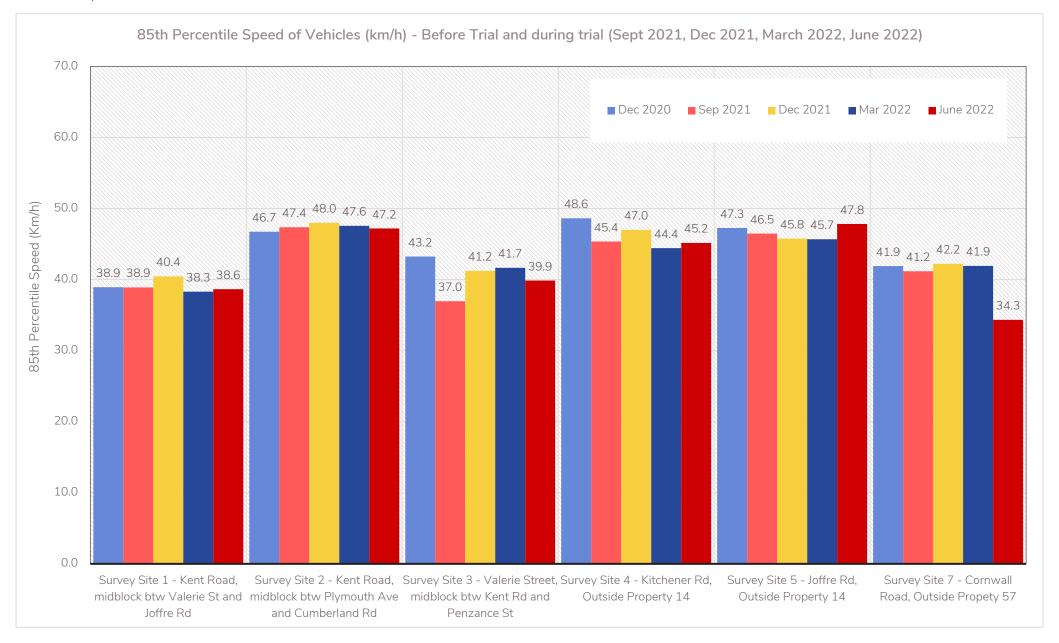
The below data shows the breakdown of the weekly average vehicle volumes at each of the survey sites.



The below data shows the breakdown of average (mean) vehicle speeds at each of the survey sites.

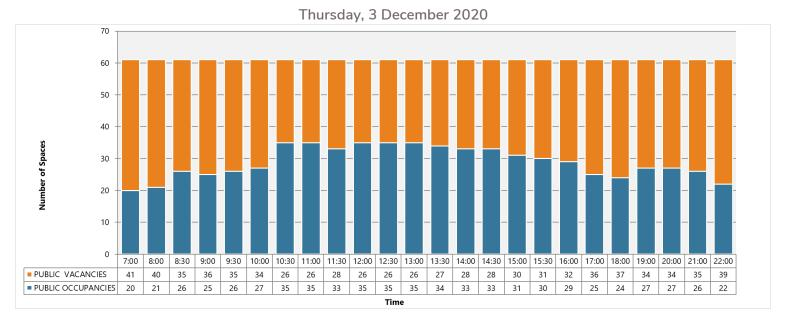


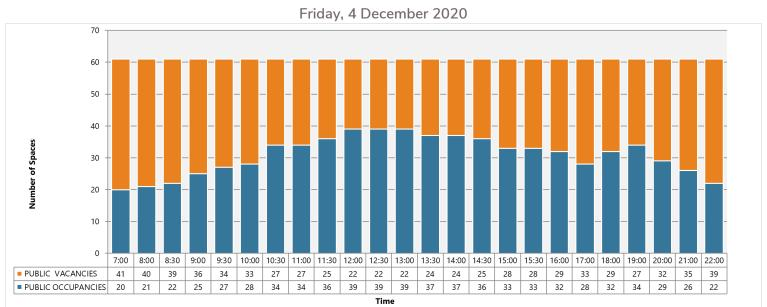
The below data shows the breakdown of 85th percentile vehicle speeds at each of the survey sites. This means that 85 per cent of vehicles are travelling at or under this speed.



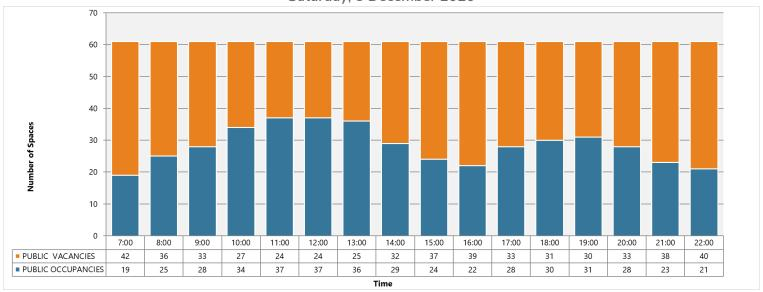
Parking Survey – Kent Road only

The below data shows the half-hourly or hourly parking occupancy of each day of the survey periods on Kent Road, Pascoe Vale.

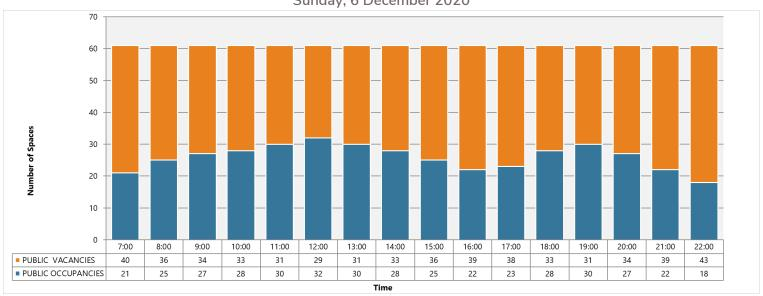




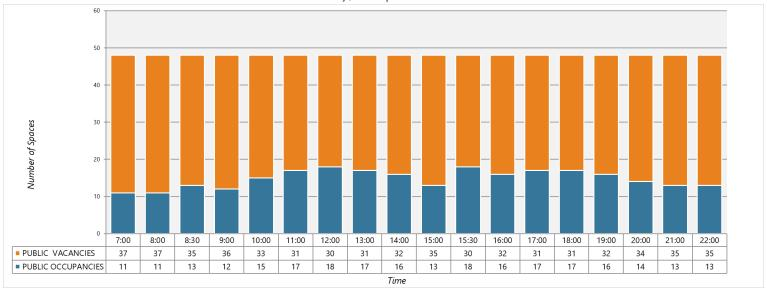
Saturday, 5 December 2020



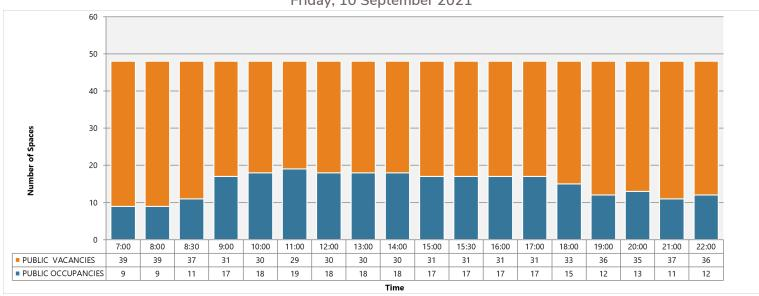
Sunday, 6 December 2020



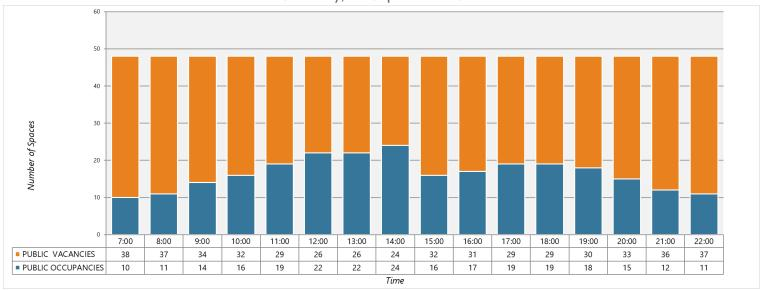
Thursday, 9 September 2021



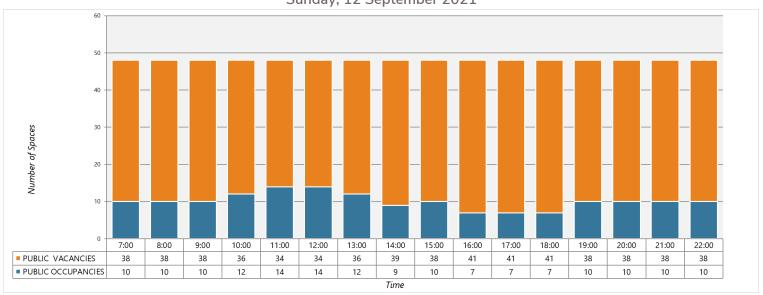
Friday, 10 September 2021



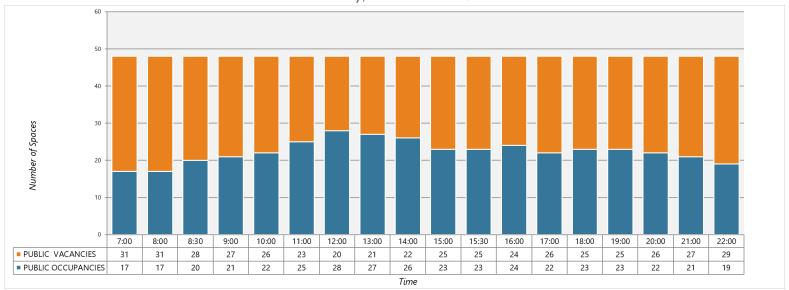
Saturday, 11 September 2021



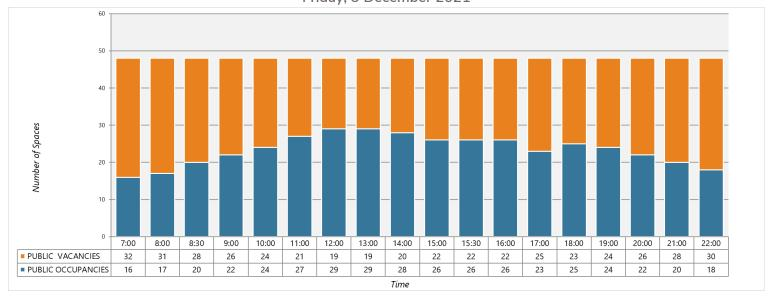
Sunday, 12 September 2021



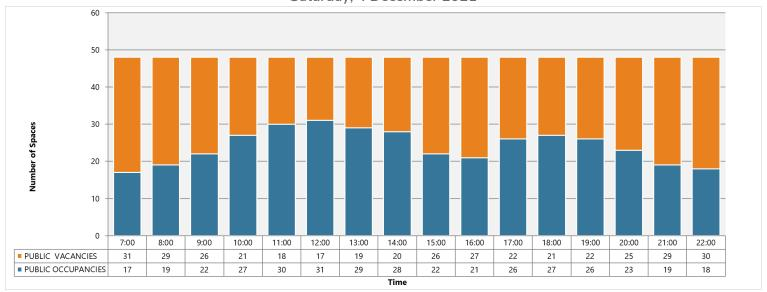
Thursday, 2 December 2021



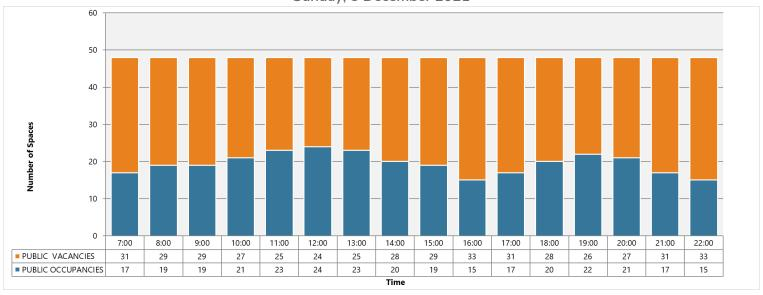
Friday, 3 December 2021



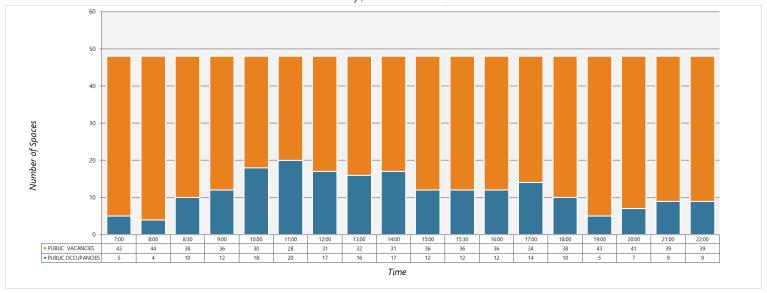
Saturday, 4 December 2021



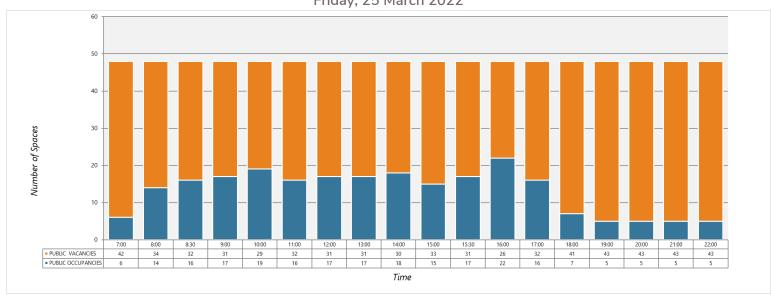
Sunday, 5 December 2021



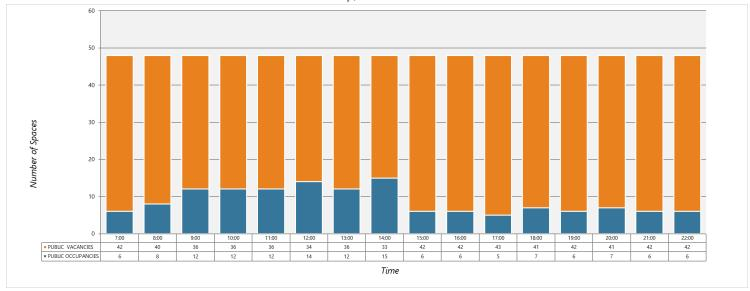
Thursday, 24 March 2022



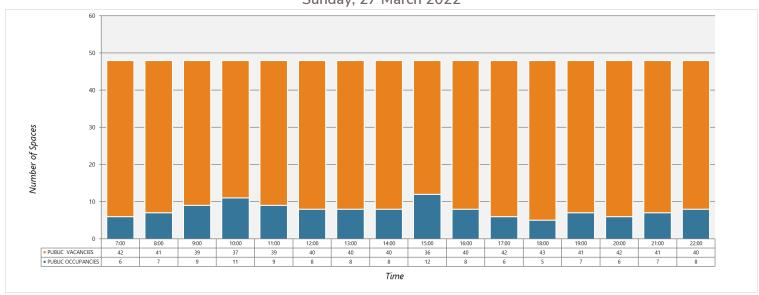
Friday, 25 March 2022



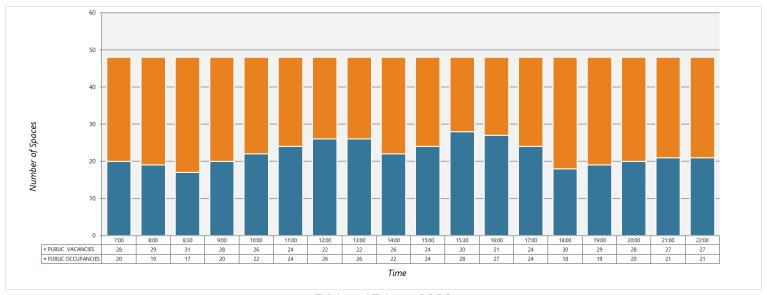
Saturday, 26 March 2022



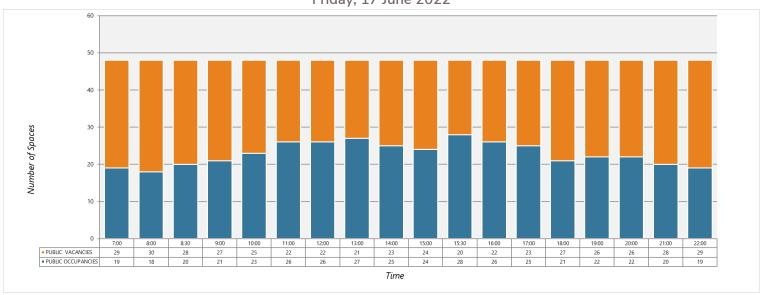
Sunday, 27 March 2022



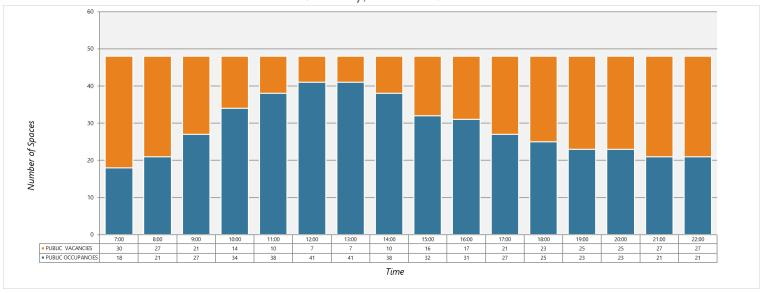
Thursday, 16 June 2022



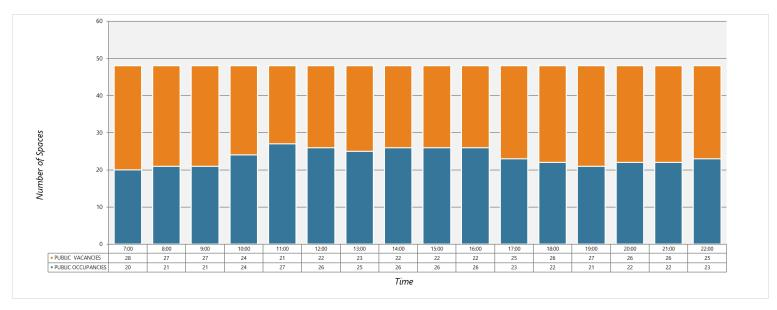
Friday, 17 June 2022



Saturday, 18 June 2022

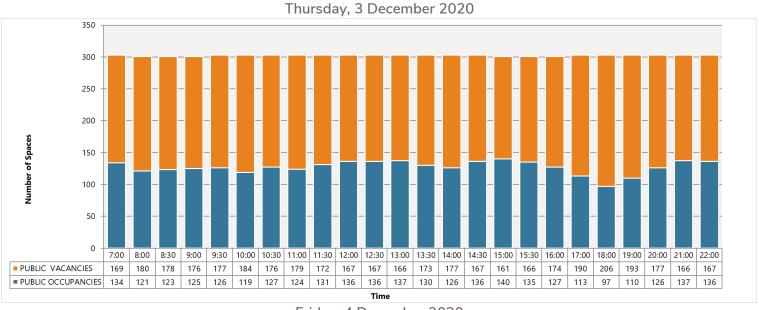


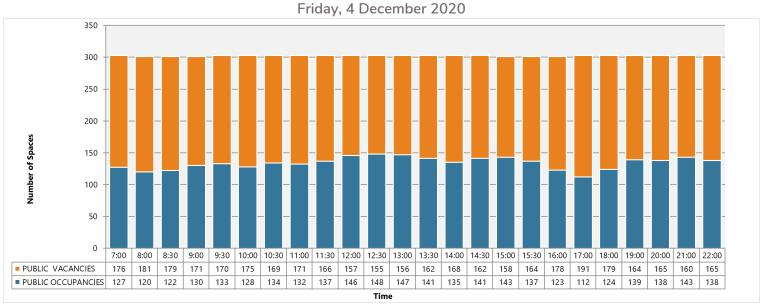
Sunday, 19 June 2022



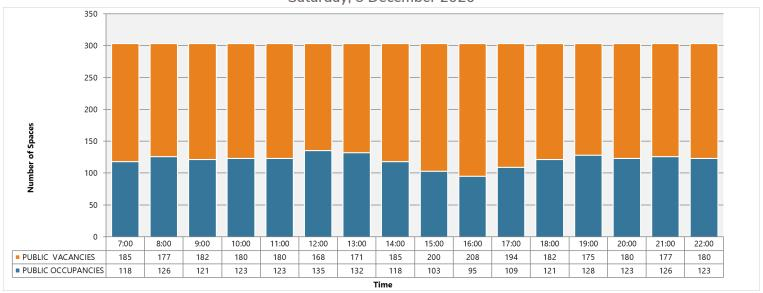
Parking Survey - Parking survey area

The below data shows the hourly parking occupancy of each day of the survey periods across the whole parking survey area including Cornwall Road, Cumberland Road, Kitchener Road, Joffre Road, Valerie Street and Kent Road in Pascoe Vale.

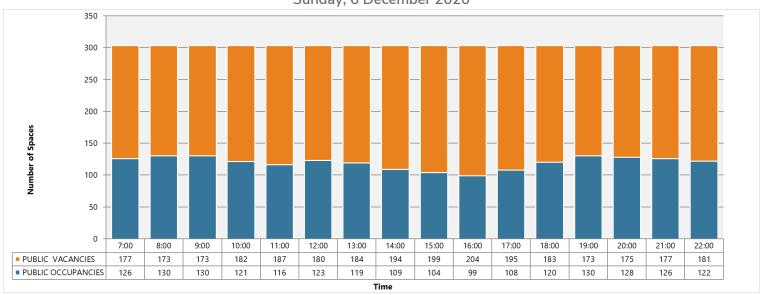




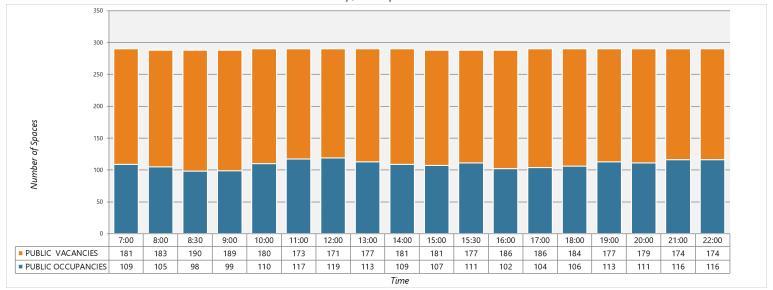
Saturday, 5 December 2020



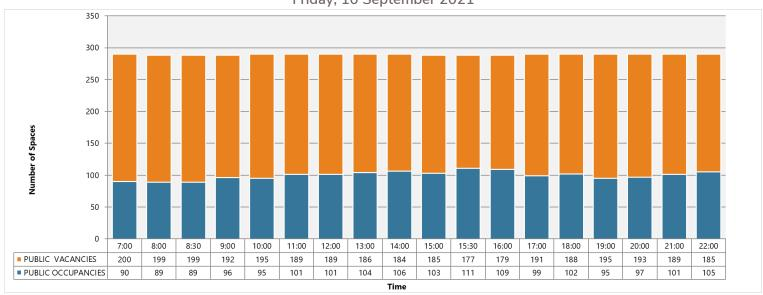
Sunday, 6 December 2020



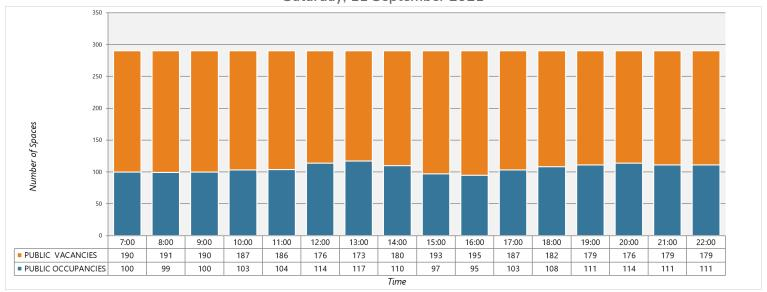
Thursday, 9 September 2021



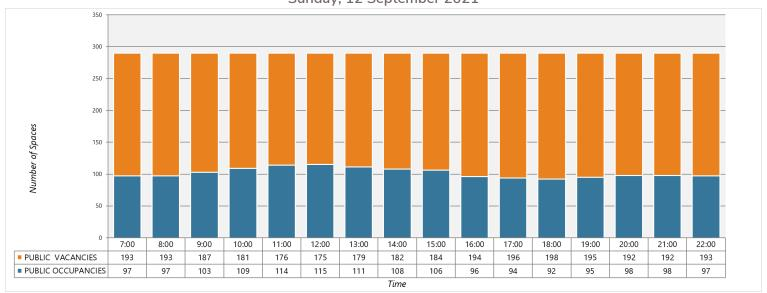
Friday, 10 September 2021



Saturday, 11 September 2021



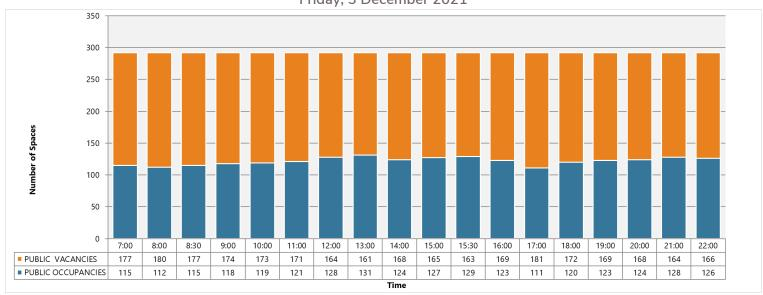
Sunday, 12 September 2021



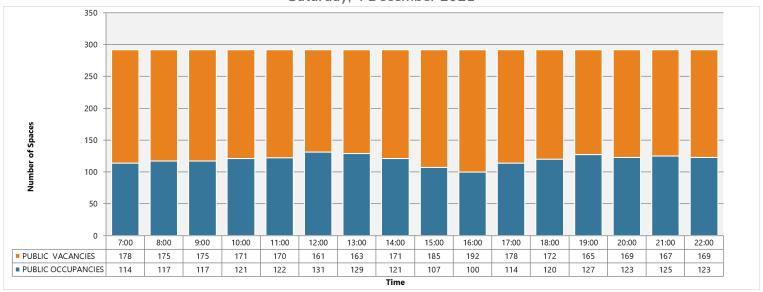
Thursday, 2 December 2021



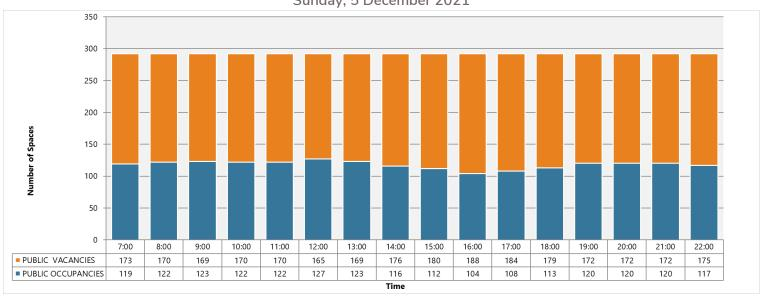
Friday, 3 December 2021



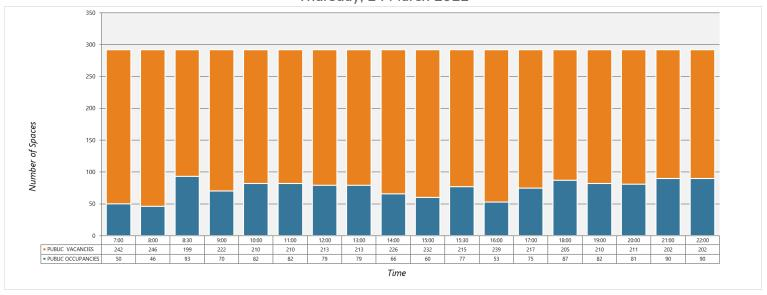
Saturday, 4 December 2021



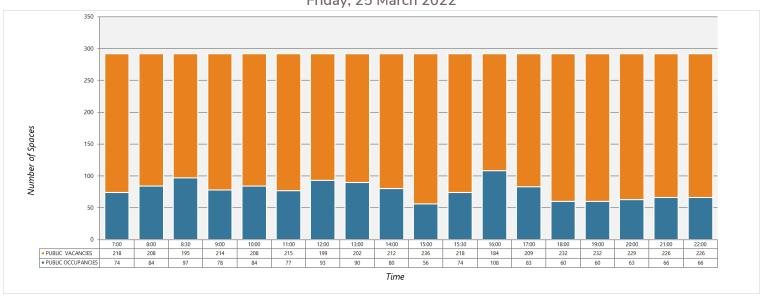
Sunday, 5 December 2021



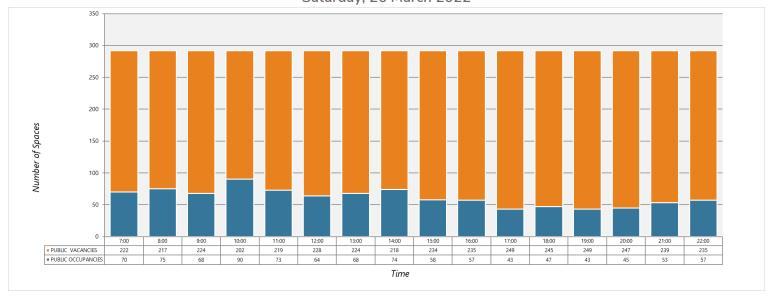
Thursday, 24 March 2022



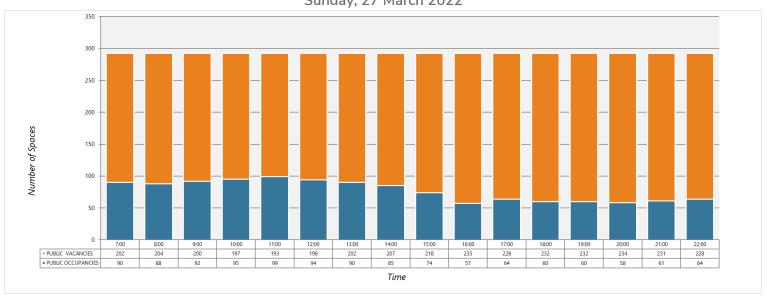
Friday, 25 March 2022



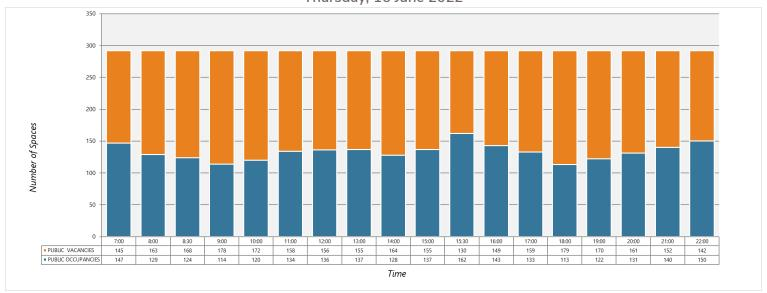
Saturday, 26 March 2022



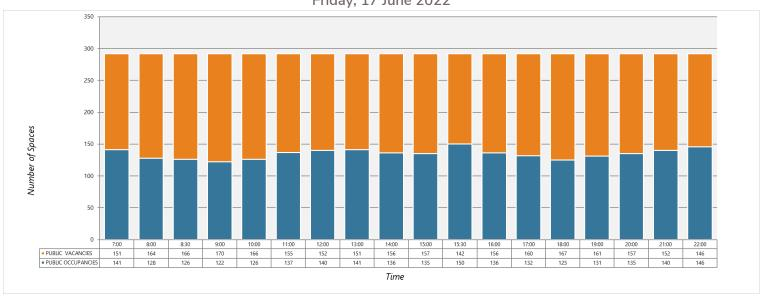
Sunday, 27 March 2022



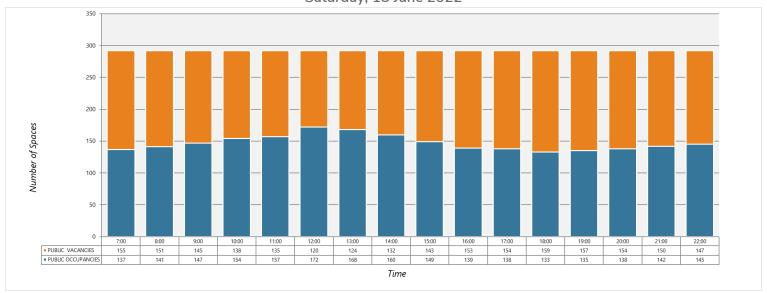
Thursday, 16 June 2022



Friday, 17 June 2022



Saturday, 18 June 2022



Sunday, 19 June 2022

